

US Census Bureau 2009-2013 5-Year American Community Survey

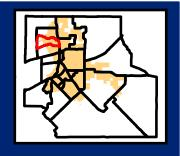




Region: The Shores / Lakeview Summit

Block Group: 1

Census Tract: 401.01



0 0.125 0.25 0.5 Miles

Lake Ray
Hubbard

This Census group is found within Rockwall County in the city of Rockwall, TX. It consists primarily of two subdivisions, The Shores and Lakeview Summit. It is bound by Lake Ray Hubbard to the West and N Goliad St (SH 205) to the East.

SEX		
	Number	Percentage
Male	1667	43.82%
Female	2137	56.18%

Ciliaic	2137 30.107	
ETHNICITY		
	Percer	ntage
White	84.6	7%
African American	2.60)%
Native American	0.50%	10/_
Indian / Alaskan	0.50%	
Asian	3.81	. %
Native Hawaiian	3.47	7%
Other	0.00)%
Two or More	4.94%	
Ethnicities		

HISPANIC/NONHISPANIC		
	Percentage	
Hispanic	12.46%	
NonHispanic	87.54%	
EDUCATION LEVEL		

EDUCATION LEVEL		
Level Obtained	Percentage	
High School or Less	1.59%	
High School Diploma	13.49%	
GED or Equivalent	0.00%	
Some College / Associates Degree	29.56%	
Bachelors	33.56%	
Masters Degree or Higher	22.25%	

Home Life

Total Population: 3,804
Median Family Income: \$132,054
Below Poverty Level: 7.25%
Average Household Size (All): 3.23
Occupied Residences: 1,179

Vacant Residences: 0 Home Owners: 3,119 Median Mortgage: \$2,403

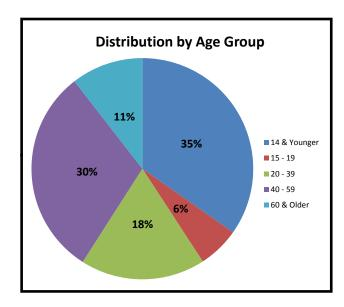
Average Household Size (Owner Occupied): 2.96

Renters: 685 Median Rent: \$1,688

Average Household Size (Renter Occupied): 5.44

Marital Status

Single: 15.35% (381) Married: 69.50% (1,725) Divorced: 10.68% (265) Widowed: 4.47% (111)



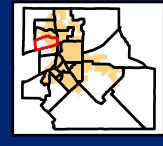


Region: Hillcrest Shores / Northshore / The Preserve /

Northern Downtown Rockwall

Block Group: 2 Census Tract: 401.01





This Census group is found within Rockwall County in the city of Rockwall, TX. It consists of many subdivisions, including Hillcrest Shores, Northshore, The Preserve, Highland Hills, and The Pinnacle. It also includes parts of Northern Downtown Rockwall. It is bound by Lake Ray Hubbard to the West, N Goliad St (SH 205) to the East, and SH 66 to the South.

SEX		
	Number	Percentage
Male	1402	50.25%
Female	1388	49.75%

Female	1388	49.75%
ETHNICITY		
Percentage		
White	78.78%	
African American	10.4	13%
Native American	0.00%	O%
Indian / Alaskan	0.00%	
Asian	0.8	2%
Native Hawaiian	0.0	0%
Other	4.2	7%
Two or More	5.70%	
Ethnicities		

HISPANIC/NONHISPANIC	
Percentage	
Hispanic	7.78%
NonHispanic	92.22%

EDUCATION LEVEL		
Level Obtained	Percentage	
High School or	15.72%	
Less	15.72/0	
High School	1.28%	
Diploma	1.20/0	
GED or	42.87%	
Equivalent	72.07/0	
Some College /		
Associates	28.89%	
Degree		
Bachelors	8.82%	
Masters Degree	2.44%	
or Higher	2.44/0	

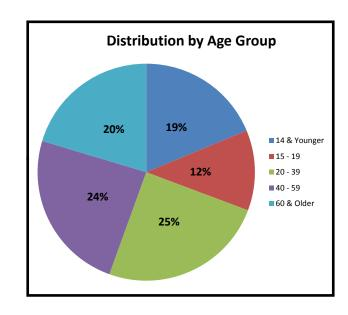
Home Life
Total Population: 2,790
Median Family Income: \$95,284
Below Poverty Level: 4.76%
Average Household Size (All): 2.86
Occupied Residences: 975
Vacant Residences: 78
Home Owners: 2,176

Median Mortgage: \$1,698 Average Household Size (Owner Occupied): 2.70

> Renters: 614 Median Rent: \$1,151

Average Household Size (Renter Occupied): 3.63

Single: 29.64% (672) Married: 59.02% (1338) Divorced: 6.40% (145) Widowed: 4.94% (112)



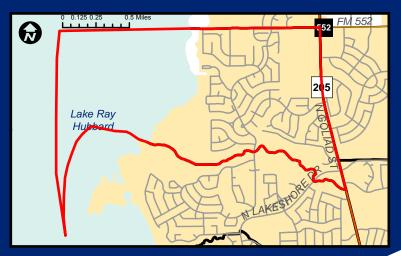


Region: The Shores / Creekside Village / Shores North

Block Group: 2

Census Tract: 401.02





This Census group is found within Rockwall County in the city of Rockwall, TX. It consists of many subdivisions including The Shores, Shores North, Promenade Harbor, and Creekside Village. It is bound by Lake Ray Hubbard to the West and N Goliad St (SH 205) to the East.

SEX		
	Number	Percentage
Male	1886	49.06%
Female	1958	50.94%

remaie	1936	50.94
ETHNICITY		
Percentage		
White	94.33%	
African American	0.49%	
Native American	0.00%	
Indian / Alaskan		
Asian	2.29%	
Native Hawaiian	0.73%	
Other	0.00%	
Two or More	2.16%	
Ethnicities		

HISPANIC/NONHISPANIC	
Percentage	
Hispanic	7.93%
NonHispanic	92.07%

EDUCATION LEVEL		
Level Obtained	Percentage	
High School or	3.51%	
Less	3.31/0	
High School	11.22%	
Diploma	11.22/0	
GED or	3.39%	
Equivalent	3.3370	
Some College /		
Associates	23.31%	
Degree		
Bachelors	44.03%	
Masters Degree	14.53%	
or Higher	14.5570	

Home Life
Total Population: 3,844
Median Family Income: \$119,113
Below Poverty Level: 0%
Average Household Size (All): 3.05

Occupied Residences: 1,260
Vacant Residences: 0

Home Owners: 3,517 Median Mortgage: \$1,866

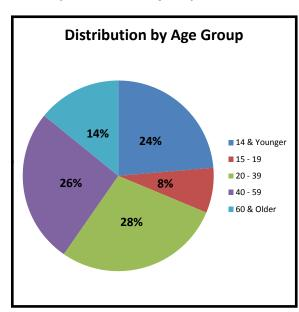
Average Household Size (Owner Occupied): 2.99

Renters: 327 Median Rent: \$890

Average Household Size (Renter Occupied): 3.85

Marital Status

Single: 20.82% (611) Married: 73.25% (2,150) Divorced: 3.34% (98) Widowed: 2.59% (76)





Region: Breezy Hill / Stone Creek / Dalton Ranch

Block Group: 1

Census Tract: 402.00



2 1 1.1 Miles

Lake Ray
Hubbard

This Census group is found within Rockwall County in the city of Rockwall, TX. It consists of many subdivisions, including Breezy Hill, Stone Creek and Dalton Ranch. It is bound by N Goliad St (SH 205) to the West and the Rockwall City Limits to the East.

SEX		
	Number	Percentage
Male	788	46.77%
Female	897	53.23%

ETHNICITY		
Percentage		
White	77.27%	
African American	2.02%	
Native American Indian / Alaskan	1.07%	
Asian	1.07%	
Native Hawaiian	0.00%	
Other	11.81%	
Two or More	6.77%	

HISPANIC/NONHISPANIC

Percentage

Hispanic	20.71%	
NonHispanic	79.29%	
EDUC	ATION LEVEL	
Level Obtained	Percentage	
High School or Less	8.78%	
High School Diploma	16.03%	
GED or Equivalent	3.38%	
Some College / Associates Degree	29.87%	
Bachelors	26.92%	
Masters Degree	15.02%	

Home Life
Total Population: 1,685
Median Family Income: \$111,111
Below Poverty Level: 6.60%
Average Household Size (AII): 2.72
Occupied Residences: 620
Vacant Residences: 30
Home Owners: 1,584

Median Mortgage: \$2,139

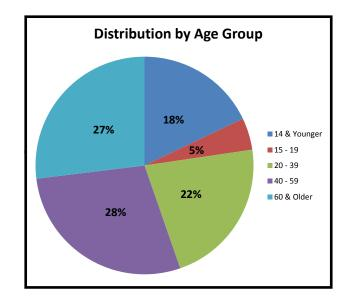
Average Household Size (Owner Occupied): 2.92

Renters: 101 Median Rent: \$ N/A

Average Household Size (Renter Occupied): 1.31

Marital Status

Single: 14.32% (198) Married: 67.32% (931) Divorced: 16.12% (223) Widowed: 2.24% (31)



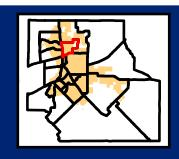


or Higher

Region: Caruth Lakes / NE Downtown Rockwall

Block Group: 2

Census Tract: 402.00





This Census group is found within Rockwall County in the city of Rockwall, TX. It consists primarily of two regions, Caruth Lakes and NE Downtown Rockwall. It is bound by N Goliad St (SH 205) to the West.

SEX				
Number Percentage				
Male	1290	45.52%		
Female	1544	54.48%		

ETHNICITY		
Percentage		
White	95.87%	
African American	0.00%	
Native American Indian / Alaskan	1.34%	
Asian	0.53%	
Native Hawaiian	0.00%	
Other	1.62%	
Two or More Ethnicities	0.64%	

HISPANIC/NONHISPANIC

HIST AIRIC/NONHIST AIRIC		
Percentage		
Hispanic	6.56%	
NonHispanic	93.44%	
EDUC	CATION LEVEL	
Level Obtained	Percentage	
High School or Less	4.64%	
High School Diploma	22.61%	
GED or Equivalent	3.09%	
Some College / Associates Degree	40.41%	
Bachelors	19.69%	
Masters Degree	4.64%	

Home Life
Total Population: 2,834
Median Family Income: \$90,547
Below Poverty Level: 2.48%
Average Household Size (All): 3.20
Occupied Residences: 886

Vacant Residences: 68 Home Owners: 2,520 Median Mortgage: \$1,678

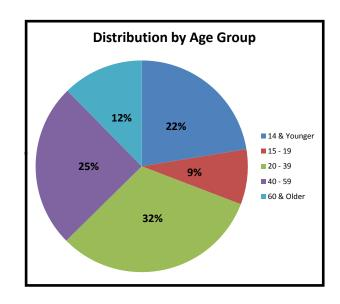
Average Household Size (Owner Occupied): 3.25

Renters: 314 Median Rent: \$907

Average Household Size (Renter Occupied): 2.83

Marital Status

Single: 26.38% (580) Married: 63.39% (1,394) Divorced: 4.50% (99) Widowed: 5.73% (126)



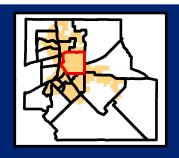


or Higher

Region: East of Downtown Rockwall

Block Group: 1

Census Tract: 403.02



This Census group is found within Rockwall County in the city of Rockwall, TX. It is located East of Downtown Rockwall. It is bound by S Goliad St, SH 276, Corporate Crossing, FM 3549, SH 66, and Clark St.

SEX		
	Number	Percentage
Male	783	51.38%
Female	741	48.62%

remaie	/41	48.62%	
ETHNICITY			
Percentage			
White	89.50%		
African American	2.89%		
Native American	0.00%		
Indian / Alaskan	0.0070		
Asian	4.00%		
Native Hawaiian	0.46%		
Other	1.18%		
Two or More	1.97%		
Ethnicities			

HISPANIC/NONHISPANIC		
Percentage		
Hispanic	10.96%	
NonHispanic	89.04%	
EDUCATION LEVEL		
evel Obtained Percentage		

EDOCATION ELVEL		
Level Obtained	Percentage	
High School or	12.71%	
Less	12.7170	
High School	19.72%	
Diploma	19.72/0	
GED or	1.58%	
Equivalent	1.56/6	
Some College /		
Associates	34.36%	
Degree		
Bachelors	19.81%	
Masters Degree	11.83%	
or Higher	11.03/0	

Home Life
Total Population: 1,524
Median Family Income: \$80,000
Below Poverty Level: 13.91%
Average Household Size (All): 1.96
Occupied Residences: 683
Vacant Residences: 88
Home Owners: 564

Home Owners: 564
Median Mortgage: \$1,324

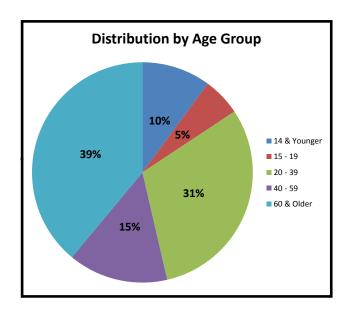
Average Household Size (Owner Occupied): 3.94

Renters: 773 Median Rent: \$928

Average Household Size (Renter Occupied): 1.43

Marital Status

Single: 23.43% (321) Married: 46.86% (642) Divorced: 21.02% (288) Widowed: 8.69% (119)





Region: E/SE of Downtown Rockwall

Block Group: 2

Census Tract: 403.02





This Census group is found within Rockwall County in the city of Rockwall, TX. It is located East and Southeast of Downtown Rockwall. It is bound by S Goliad St, Clark St, and SH 66.

SEX		
	Number	Percentage
Male	379	39.36%
Female	584	60.64%

ETHNICITY		
	Percentage	
White	71.34%	
African American	22.53%	
Native American Indian / Alaskan	0.00%	
Asian	0.00%	
Native Hawaiian	0.00%	
Other	0.00%	
Two or More Ethnicities	6.13%	

HISPANIC/NONHISPANIC		
Percentage		
Hispanic	6.13%	
NonHispanic	91.59%	

EDUCATION LEVEL		
Level Obtained	Percentage	
High School or Less	19.54%	
High School Diploma	33.33%	
GED or Equivalent	6.26%	
Some College / Associates Degree	28.86%	
Bachelors	5.36%	
Masters Degree or Higher	6.64%	

Home Life
Total Population: 963
Median Family Income: \$41,200
Below Poverty Level: 7.34%
Average Household Size (All): 2.38
Occupied Residences: 335
Vacant Residences: 43

Home Owners: 473 Median Mortgage: \$1,231

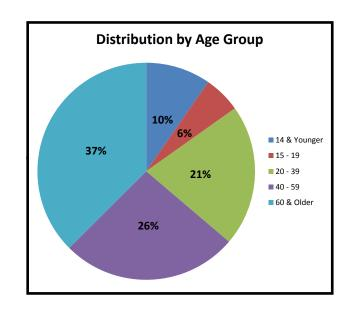
Average Household Size (Owner Occupied): 2.21

Renters: 323 Median Rent: \$848

Average Household Size (Renter Occupied): 2.67

Marital Status Single: 24.83% (216) Married: 27.13% (236)

Divorced: 25.52% (222) Widowed: 22.53% (196)





Region: Stonebridge Meadows / SW Downtown Rockwall

Block Group: 3

Census Tract: 403.02





This Census group is found within Rockwall County in the city of Rockwall, TX. It is located Southwest of Downtown Rockwall. It is bound by Lake Ray Hubbard on the West, S Goliad St (SH 205) to the East and SH 66 to the North.

SEX		
	Number	Percentage
Male	721	42.76%
Female	965	57.24%

Female	965	57.24%	
ETHNICITY			
Percentage			
White	87.72%		
African American	0.00%		
Native American	0.42%		
Indian / Alaskan			
Asian	10.56%		
Native Hawaiian	0.00%		
Other	0.00%		
Two or More	1.30%		

HISPANIC/NONHISPANIC		
Percentage		
Hispanic	3.80%	
NonHispanic	96.20%	
EDUCATION LEVEL		
Lavial Obtains al	D	

Ethnicities

EDUCATION LEVEL		
Level Obtained	Percentage	
High School or Less	2.16%	
High School Diploma	29.45%	
GED or Equivalent	0.00%	
Some College / Associates Degree	22.80%	
Bachelors	32.47%	
Masters Degree	13.13%	

Home Life
Total Population: 1,686
Median Family Income: \$78,250
Below Poverty Level: 1.94%
Average Household Size (AII): 2.85
Occupied Residences: 592
Vacant Residences: 0

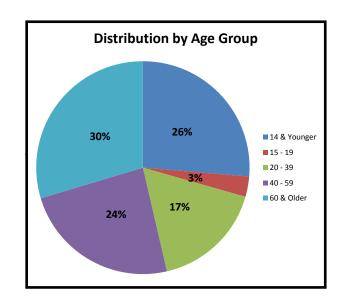
Home Owners: 1,437 Median Mortgage: \$1,995

Average Household Size (Owner Occupied): 3.16

Renters: 249 Median Rent: \$685

Average Household Size (Renter Occupied): 1.82

Marital Status Single: 7.57% (94) Married: 79.47% (987) Divorced: 9.90% (123) Widowed: 3.06% (38)





Region: Lakeside Village / Turtle Cove

Block Group: 4

Census Tract: 403.02





This Census group is found within Rockwall County in the city of Rockwall, TX. It consists primarily of 2 subdivisions, Turtle Cove and Lakeside Village. It is bound by Lake Ray Hubbard on the West, Ridge Rd to the East, and I30E to the South.

SEX		
	Number	Percentage
Male	901	50.03%
Female	900	49.97%

ETHNICITY			
Percentage			
White	94.56%		
African American	1.33%		
Native American Indian / Alaskan	0.00%		
Asian	1.94%		
Native Hawaiian	0.00%		
Other	0.00%		
Two or More Ethnicities	2.17%		

HISPANIC/NONHISPANIC		
Percentage		
Hispanic	13.27%	
NonHispanic	86.73%	

EDUCATION LEVEL		
Level Obtained	Percentage	
High School or	4.22%	
Less	4.22/0	
High School	19.01%	
Diploma	19.01/6	
GED or	1.79%	
Equivalent	1.7570	
Some College /		
Associates	41.89%	
Degree		
Bachelors	15.37%	
Masters Degree	17.73%	
or Higher	17.7376	

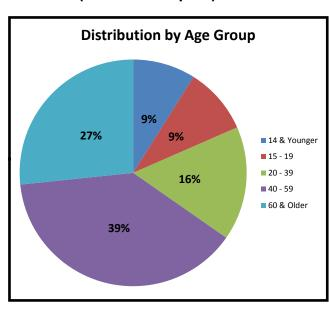
Home Life
Total Population: 1,801
Median Family Income: \$97,283
Below Poverty Level: 0.62%
Average Household Size (All): 2.75
Occupied Residences: 644
Vacant Residences: 86
Home Owners: 1,573

Median Mortgage: \$1,995 Average Household Size (Owner Occupied): 2.70

Renters: 201 Median Rent: \$1,392

Average Household Size (Renter Occupied): 3.24

Marital Status Single: 24.76% (406) Married: 62.68% (1,028) Divorced: 5.61% (92) Widowed: 6.95% (114)





Region: Pebblebrook / Mission Rockwall / Waterstone Estates /

Sonoma Court / Canyon Ridge

Block Group: 5

Census Tract: 403.02





This Census group is found within Rockwall County in the city of Rockwall, TX. It consists of many residential communities, including Pebblebrook Apartments, Mission Rockwall Apartments, Waterstone Estates, Sonoma Court Apartments, and Canyon Ridge Apartments. It is bound by Ridge Rd on the West, S Goliad St (SH 205) to the NE and I30E to the S/SE

SEX		
	Number	Percentage
Male	621	43.89%
Female	794	56.11%

ETHNICITY		
	Percentage	
White	86.64%	
African American	3.67%	
Native American Indian / Alaskan	0.00%	
Asian	5.23%	
Native Hawaiian	3.96%	
Other	0.00%	
Two or More Ethnicities	0.49%	

HISPANIC/NONHISPANIC		
Percentage		
Hispanic	9.75%	
NonHispanic	90.25%	

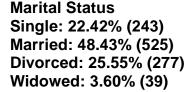
EDUCATION LEVEL		
Level Obtained	Percentage	
High School or	1.86%	
Less	1.00/6	
High School	25.53%	
Diploma	23.33/0	
GED or	0.00%	
Equivalent	0.0076	
Some College /		
Associates	41.39%	
Degree		
Bachelors	27.26%	
Masters Degree	3.97%	
or Higher	3.37/0	

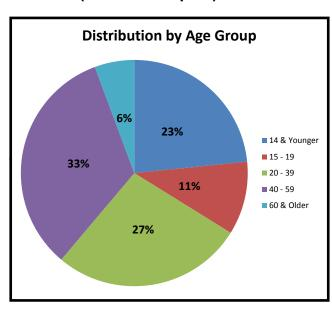
Home Life
Total Population: 1,415
Median Family Income: \$49,464
Below Poverty Level: 0%
Average Household Size (AII): 2.10
Occupied Residences: 675
Vacant Residences: 44
Home Owners: 190

Median Mortgage: \$1,411
Average Household Size (Owner Occupied): 2.79

Renters: 1,225 Median Rent: \$915

Average Household Size (Renter Occupied): 2.02







Region: Rockwall Lake Estates / Oaks of Buffalo Way

Block Group: 1

Census Tract: 405.03





This Census group is found within Rockwall County in the city of Rockwall, TX. It consists primarily of 2 communities, Rockwall Lake Estates and Oaks of Buffalo Way. It is bound by Horizon Rd on the Southwest, FM 549 on the Southeast, and S Goliad St on the Northeast.

SEX		
	Number	Percentage
Male	1,019	55.99%
Female	801	44.01%

ETHNICITY		
	Percentage	
White	100.00%	
African American	0.00%	
Native American Indian / Alaskan	0.00%	
Asian	0.00%	
Native Hawaiian	0.00%	
Other	0.00%	
Two or More Ethnicities	0.00%	

HISPANIC/NONHISPANIC			
	Percentage		
Hispanic	56.70%		
NonHispanic	43.30%		
EDUCATION LEVEL			
Level Obtained	Percentage		
High School or	59.42%		

Level Obtained	Percentage	
High School or	59.42%	
Less	33.42/6	
High School	24.32%	
Diploma	24.32/0	
GED or	3.60%	
Equivalent	3.00%	
Some College /		
Associates	10.45%	
Degree		
Bachelors	1.03%	
Masters Degree	1.20%	
or Higher	1.20%	

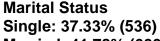
Home Life
Total Population: 1,820
Median Family Income: \$50,375
Below Poverty Level: 23.49%
Average Household Size (All): 3.30
Occupied Residences: 552
Vacant Residences: 40
Home Owners: 1,165

Median Mortgage: \$990

Average Household Size (Owner Occupied): 2.79

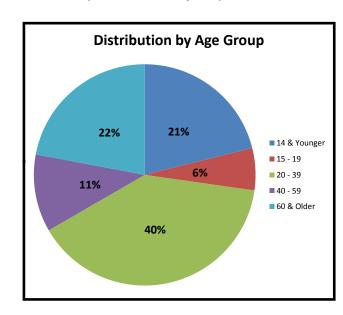
Renters: 655 Median Rent: \$605

Average Household Size (Renter Occupied): 4.89



Married: 41.78% (600) Divorced: 9.12% (131) Widowed: 11.77% (169

Widowed: 11.77% (169)





Region: Windmill Ridge / Lynden Park

Block Group: 2

Census Tract: 405.03





This Census group is found within Rockwall County in the city of Rockwall, TX. It consists primarily of 2 communities, Windmill Ridge Estates and Lynden Park Estates. It is bound by Horizon Rd on the Southwest and I30E on the North.

SEX		
	Number	Percentage
Male	1,175	53.10%
Female	1,038	46.90%

ETHNICITY		
	Percentage	
White	81.47%	
African American	7.05%	
Native American Indian / Alaskan	0.72%	
Asian	0.00%	
Native Hawaiian	0.00%	
Other	3.80%	
Two or More Ethnicities	6.96%	

HISPANIC/NONHISPANIC		
	Percentage	
Hispanic	23.18%	
NonHispanic	76.82%	
EDUCATION LEVEL		
Level Obtained	Percentage	

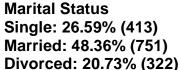
EDUCATION LEVEL		
Level Obtained	Percentage	
High School or	0.54%	
Less	0.5470	
High School	15.83%	
Diploma	13.03/0	
GED or	5.35%	
Equivalent	3.3370	
Some College /		
Associates	44.34%	
Degree		
Bachelors	27.75%	
Masters Degree	6.19%	
or Higher	0.1976	

Home Life
Total Population: 2,213
Median Family Income: \$87,642
Below Poverty Level: 4.15%
Average Household Size (All): 3.05
Occupied Residences: 726
Vacant Residences: 28
Home Owners: 1,744

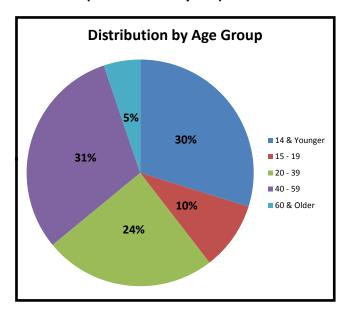
Median Mortgage: \$1,457
Average Household Size (Owner Occupied): 3.10

Renters: 469 Median Rent: \$1,136

Average Household Size (Renter Occupied): 2.88



Widowed: 4.31% (67)





Region: Rockwall Lake Estates / Lynden Park / Highland Meadows

Block Group: 3

Census Tract: 405.03



276 SH 276

Lake Ray

Hubbard

200

200

200

EM 549

This Census group is found within Rockwall County in the city of Rockwall, TX. It consists of many subdivisions, including Rockwall Lake Estates, Lynden Park, and Highland Meadows. It is bound by Horizon Rd on the Southwest, I30E on the Northwest, and S Goliad St (SH 205) on the Northeast.

SEX		
	Number	Percentage
Male	1,541	52.96%
Female	1,369	47.04%

ETHNICITY		
	Percentage	
White	86.29%	
African American	7.15%	
Native American Indian / Alaskan	0.17%	
Asian	3.68%	
Native Hawaiian	0.00%	
Other	2.71%	
Two or More Ethnicities	0.00%	

HISPANIC/NONHISPANIC		
	Percentage	
Hispanic	49.79%	
NonHispanic	50.21%	
EDUC	CATION LEVEL	
Level Obtained	Percentage	
High School or	32.14%	
Less	32.14/0	
High School	15.65%	
Diploma	13.03/0	
GED or	0.89%	
Equivalent	0.0370	
Some College /		
Associates	33.93%	
Degree		
Bachelors	15.21%	
Masters Degree	2.17%	

Home Life
Total Population: 2,910
Median Family Income: \$79,013
Below Poverty Level: 9.87%
Average Household Size (All): 3.95
Occupied Residences: 736
Vacant Residences: 69
Home Owners: 1,997

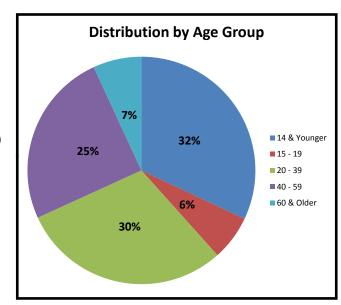
Median Mortgage: \$1,498 Average Household Size (Owner Occupied): 3.64

Renters: 913 Median Rent: \$1,204

Average Household Size (Renter Occupied): 4.86

Marital Status
Single: 24.81%

Single: 24.81% (491) Married: 64.63% (1,279) Divorced: 8.44% (167) Widowed: 2.12% (42)





or Higher

Region: Lago Vista / The Harbor / Chandlers Landing / Signal Ridge

Block Group: 3

Census Tract: 405.04





This Census group is found within Rockwall County in the city of Rockwall, TX. It consists of many subdivisions, including Lago Vista, Chandlers Landing, and Signal Ridge. It is bound by Lake Ray Hubbard on the West, I30E on the North, Horizon Rd on the Northeast, and Ridge Rd on the East.

SEX		
	Number	Percentage
Male	1,164	41.36%
Female	1,650	58.64%

ETHNICITY		
	Percentage	
White	98.47%	
African American	0.64%	
Native American Indian / Alaskan	0.00%	
Asian	0.89%	
Native Hawaiian	0.00%	
Other	0.00%	
Two or More Ethnicities	0.00%	

HISPANIC/NONHISPANIC		
Percentage		
Hispanic	9.35%	
NonHispanic	90.65%	

EDUCATION LEVEL		
Level Obtained	Percentage	
High School or	1.86%	
Less	1.00/0	
High School	19.47%	
Diploma		
GED or	1.59%	
Equivalent	1.5570	
Some College /		
Associates	27.63%	
Degree		
Bachelors	51.59%	
Masters Degree	17.34%	
or Higher	17.54/0	

Home Life
Total Population: 2,814
Median Family Income: \$120,625
Below Poverty Level: 2.87%
Average Household Size (All): 2.21
Occupied Residences: 1,272
Vacant Residences: 317

Home Owners: 2,343 Median Mortgage: \$2,119

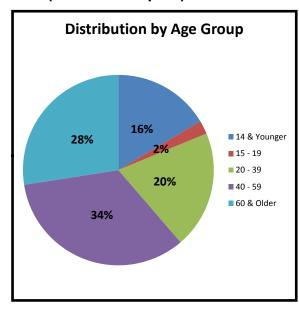
Average Household Size (Owner Occupied): 2.17

Renters: 471 Median Rent: \$1,229

Average Household Size (Renter Occupied): 2.44

Marital Status

Single: 15.82% (372) Married: 64.88% (1,526) Divorced: 13.73% (323) Widowed: 5.57% (131)

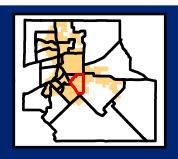




Region: Hickory Ridge / Lofland Lake Estates / Lofland Farms

Block Group: 1

Census Tract: 405.05



This Census group is found within Rockwall County in the city of Rockwall, TX. It consists primarily of 3 subdivisions, Hickory Ridge, Lofland Lake Estates and Lofland Farms. It is bound by S Goliad St on the Southwest, FM 549 on the South and East, and SH 276 on the North.

SEX		
	Number	Percentage
Male	1,963	56.31%
Female	1,523	43.69%

ETHNICITY		
	Percentage	
White	80.06%	
African American	14.83%	
Native American Indian / Alaskan	0.20%	
Asian	0.00%	
Native Hawaiian	0.00%	
Other	0.00%	
Two or More Ethnicities	4.91%	

HISPANIC/NONHISPANIC		
Percentage		
Hispanic	12.59%	
NonHispanic	87.41%	

EDUCATION LEVEL		
Level Obtained	Percentage	
High School or Less	5.16%	
High School Diploma	14.89%	
GED or Equivalent	1.79%	
Some College / Associates Degree	39.37%	
Bachelors	24.53%	
Masters Degree or Higher	14.26%	

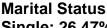
Home Life
Total Population: 3,486
Median Family Income: \$74,228
Below Poverty Level: 11.51%
Average Household Size (All): 3.31
Occupied Residences: 1,052
Vacant Residences: 0

Home Owners: 2,862 Median Mortgage: \$1,584

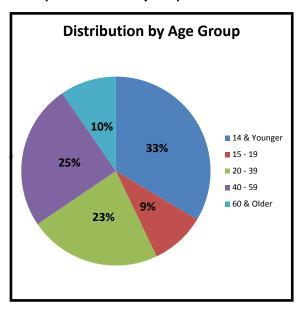
Average Household Size (Owner Occupied): 3.15

Renters: 624 Median Rent: \$1,691

Average Household Size (Renter Occupied): 4.39



Single: 26.47% (613) Married: 61.49% (1,424) Divorced: 8.89% (206) Widowed: 3.15% (73)





Region: Meadowcreek Estates

Block Group: 3

Census Tract: 405.05



0 0.0% 0.15 0.3 Miles SH 276 270 BS WAN PS ST 276 270 PS ST 276 276 270 PS ST 276 276 270 PS ST 276 276 270 PS ST 276 276 270 PS ST 276 276 270 PS ST 276 276 270 PS ST 276 276 270 PS ST 276 270 PS S

This Census group is found within Rockwall County in the city of Rockwall, TX. It consists primarily of the subdivision Meadowcreek Estates. It is bound by S Goliad St on the Southwest, and SH 276 on the North.

SEX		
	Number	Percentage
Male	1,115	52.89%
Female	993	47.11%

ETHNICITY		
	Percentage	
White	75.76%	
African American	0.16%	
Native American Indian / Alaskan	0.00%	
Asian	1.14%	
Native Hawaiian	0.00%	
Other	1.00%	
Two or More Ethnicities	6.17%	

HISPANIC/NONHISPANIC	
	Percentage
Hispanic	9.77%
NonHispanic	90.23%
EDUCATION LEVEL	
Level Obtained	Percentage

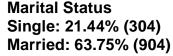
Level Obtained	Percentage
High School or	0.00%
Less	
High School	20.82%
Diploma	
GED or	2.69%
Equivalent	
Some College /	
Associates	43.45%
Degree	
Bachelors	21.42%
Masters Degree	11.62%
or Higher	

Home Life
Total Population: 2,108
Median Family Income: \$100,694
Below Poverty Level: 4.30%
Average Household Size (All): 3.32
Occupied Residences: 634
Vacant Residences: 24
Home Owners: 1,539

Median Mortgage: \$1,504 Average Household Size (Owner Occupied): 3.25

Renters: 569 Median Rent: \$1,240

Average Household Size (Renter Occupied): 3.56



Divorced: 9.80% (139) Widowed: 5.01% (71)

